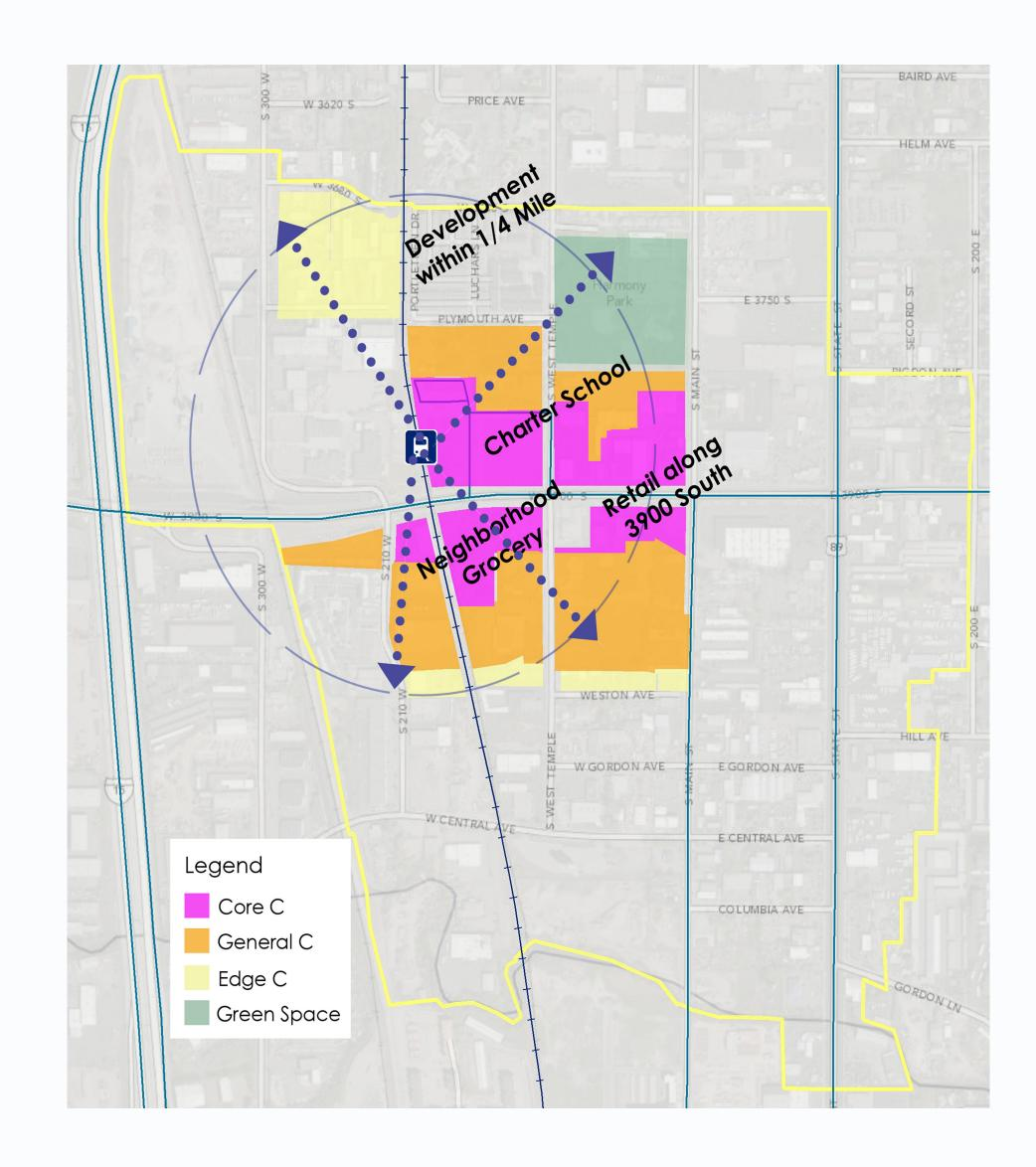
Meadowbrook Station Scenario Comparison



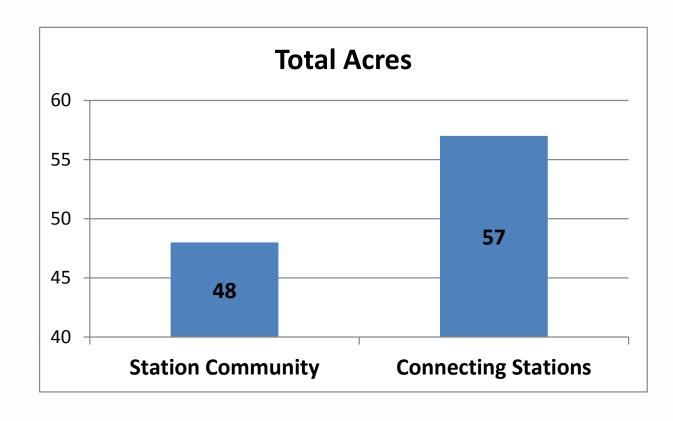
Scenario A: Station Community

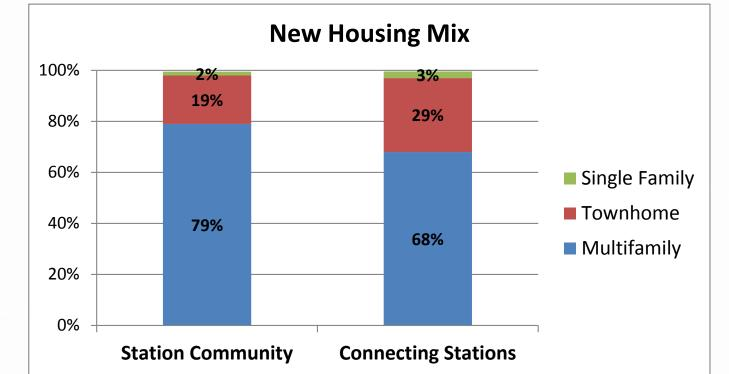


3900 South and West Temple - Looking Northwest

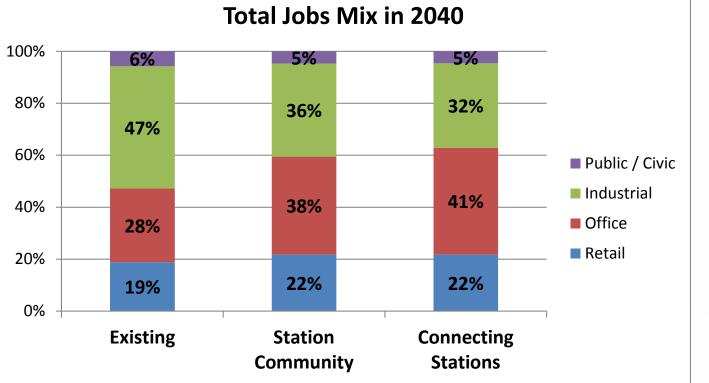


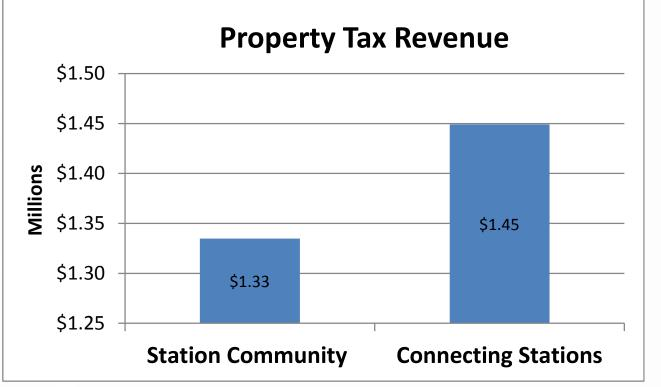
Benefits & Impacts





Future Possibilities





Sales Tax Revenue

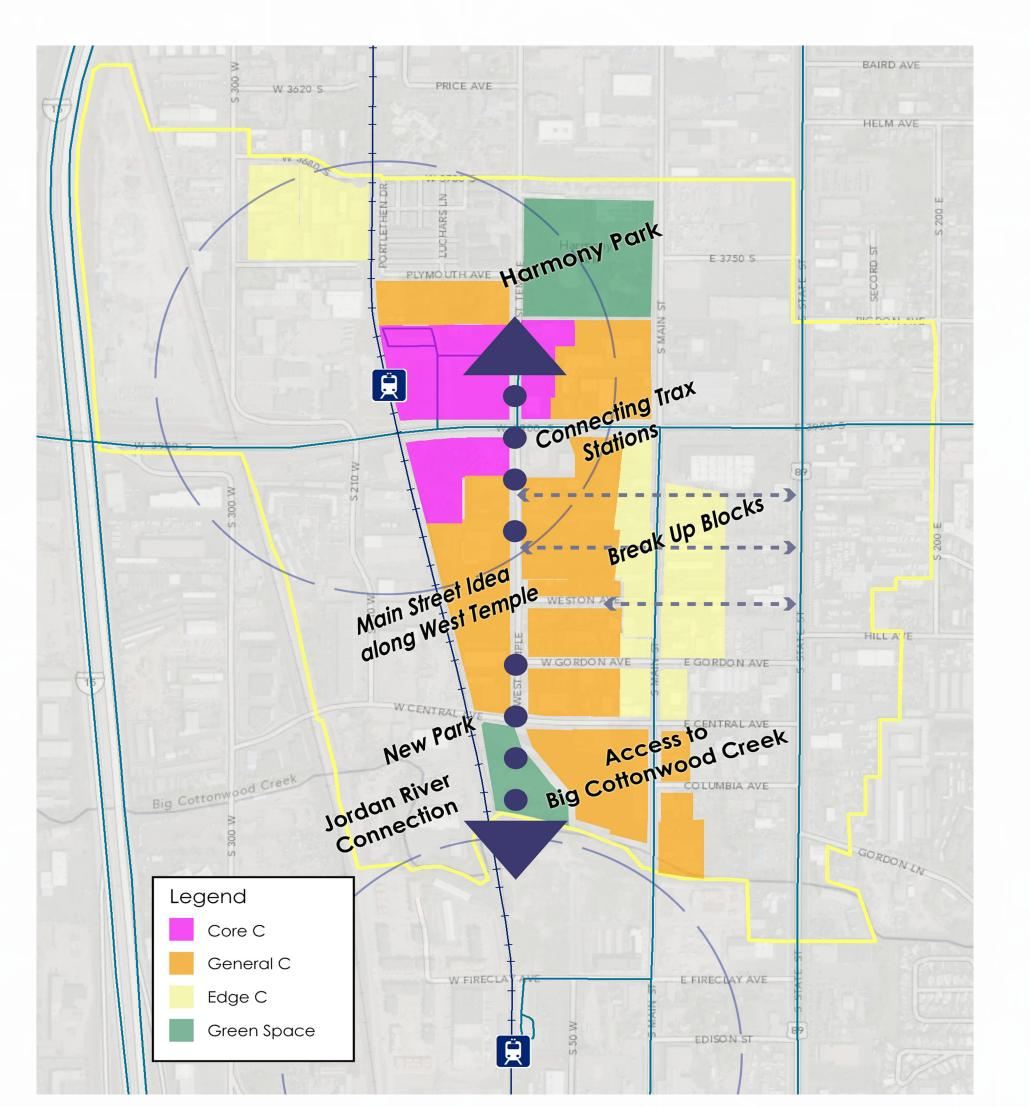
- Housing focused within ¹/₄ mile of Trax station
- 3-4 story buildings
- Neighborhood services in lower levels of buildings
- Neighborhood grocery
- Charter school
- Retail along 3900 South

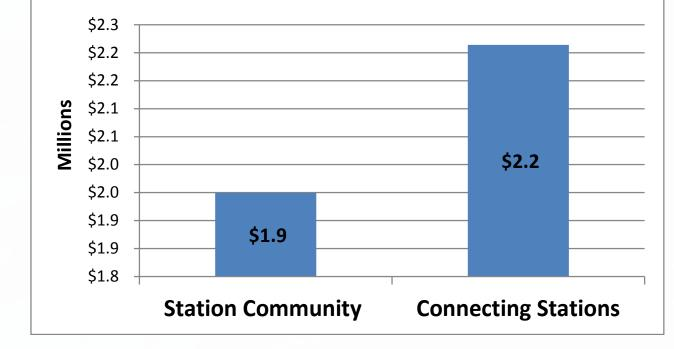
Scenario B: Connecting Stations

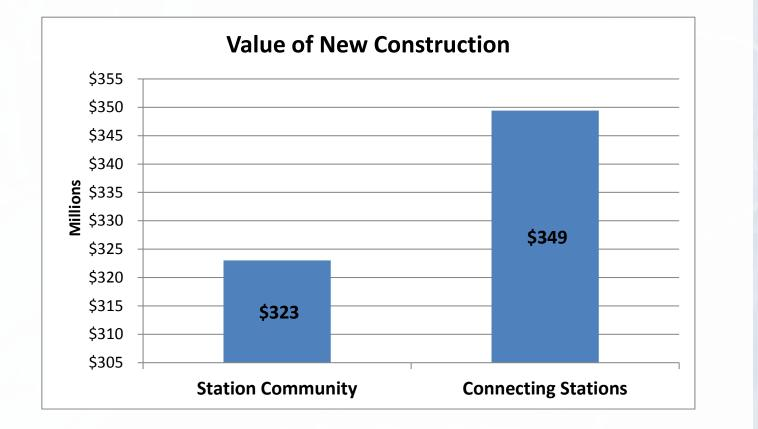
West Temple and Gordon Ave - Looking North

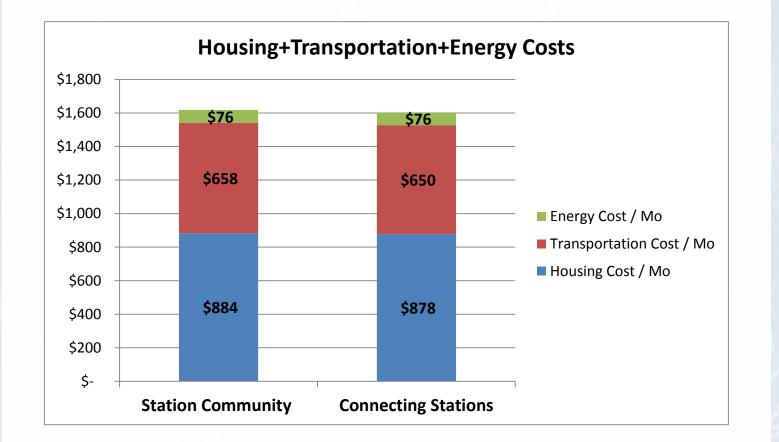


Current Conditions









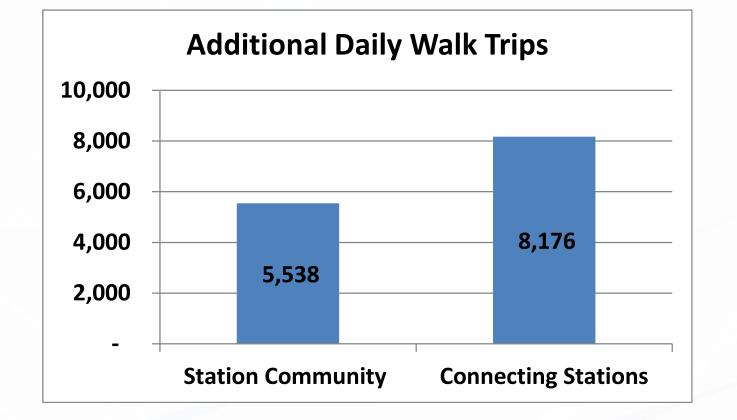


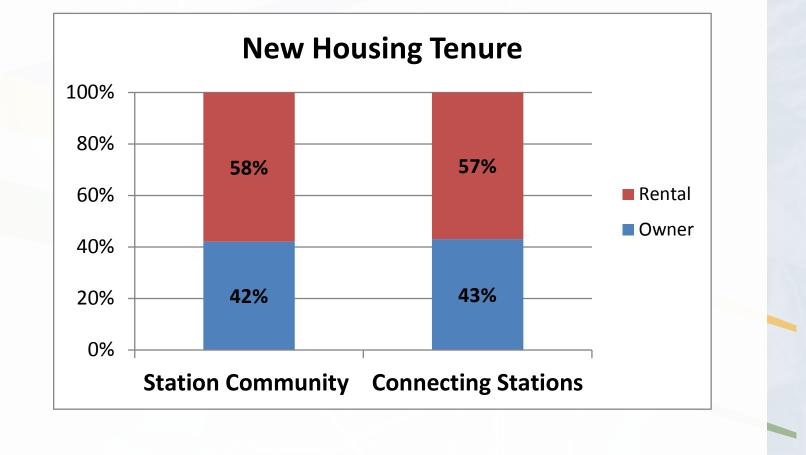
Future Possibilities

 Housing focused along West Temple between Meadowbrook and Fireclay stations Connect West Temple and Birkhill Blvd

 Neighborhood services along West Temple

Access to Big Cottonwood Creek







DEPARTMENT OF <u>City & Metropolitan Planning</u> COLLEGE OF ARCHITECTURE + PLANNING | THE UNIVERSITY OF UTAH









